EXECUTIVE SUMMARY OF DRAFT ENVIRONMENTAL IMPACT ASSESSMENT

AND

ENVIRONMENT MANAGEMENT PLAN FOR OBTAINING

Environmental Clearance under EIA Notification – 2006

Schedule Sl. No. 1 (a) (i): Mining Project

"B1" CATEGORY – MINOR MINERAL – CLUSTER – NON-FOREST LAND

CLUSTER EXTENT = 18.14.5 hectares

ROUGHSTONE AND GRAVEL QUARRY

At

Thollamur Village, Vanur Taluk, Villupuram District,

Tamil Nadu State

ToR Letter No. SEIAA-TN/F.No.9772/SEAC/ToR-1467/2023 Dated:31.05.2023.

NAME AND ADDRESS OF THE PROPOSED PROJECT PROPONENT

Name and Address

Extent & S.F.No.

G.Arjunan, S/o.Govindasamy, No.63, Drowpathi Amman Kovil Street, Thiruvakkarai Village, Vanur Taluk, Villupuram District – 604 304.

2.10.5 ha & S.F.No. 16/6, 16/7, 16/9 & 16/10

ENVIRONMENTAL CONSULTANT

GEO TECHNICAL MINING SOLUTIONS



No: 1/213-B, Ground Floor, Natesan Complex Oddapatti, Collectorate Post office, Dharmapuri-636705. Tamil Nadu. E-mail: <u>info.gtmsdpi@gmail.com</u>, Website: <u>www.gtmsind.com</u> NABET ACC. NO: NABET/EIA/2124/SA 0184 Valid till: Dec 31, 2023



ENVIRONMENTAL LAB Ekdant Enviro Services (p) Limited

March through May, 2023

CHAPTER I

INTRODUCTION

As the proposed rough stone and gravel mining project, known as P1 falls within the 500 m radius cluster of quarries with the total extent of >5 ha (**i.e., 18.14.5 ha**), it is classified under category "B1" and requires submission of EIA report for grant of Environmental Clearance (EC) after conducting public hearing. The cluster contains only three proposed projects, known as P1, P2 and P3. All the projects mentioned above have been taken for cluster extent calculation as per MoEF & CC Notification S.O. 2269 (E) Dated 1st July 2016, as shown in Figure 1.1.

This EIA draft discusses the cumulative impacts of 3 proposed projects in a cluster on the environment and provides a detailed Environmental Management Plan (EMP) to minimize the adverse impacts of those projects situated in the cluster falling in Thollamur Village, Vanur Taluk, Villupuram District and Tamil Nadu State. In compliance with ToR obtained vide Letter No. SEIAA-TN/F.No.9772/SEAC/ToR-1467/2023 Dated 31.05.2023, this EIA report has been prepared for the project proponent, Mr. G. Arjunan applied for rough stone and gravel quarry lease in the Patta land falling in S.F.No.16/6, 16/7, 16/9 & 16/10 over an extent of 2.10.5 ha in Thollamur Village, Vanur Taluk, Villupuram District and Tamil Nadu. This EIA report takes into account the rough stone quarries within the cluster of 500 m radius from the periphery of the proposed project site. The cluster contains three proposed projects, known as P1, P2 and P3, Four Existing project, known as E1, E2, E3, and E4. All the projects mentioned above have been taken for cluster extent calculation as per MoEF & CC Notification S.O. 2269(E) Dated 1st July 2016. The total extent of all the quarries is 18.14.5 ha, also known as the cluster extent. The quarries involved in the calculation of cluster extent are shown in Figure 1.1.

Table 1.1 Details of Project Proponent

| Name of the Project Proponent | Mr. G. Arjunan | |
|-------------------------------|--------------------------------------|--|
| | S/o. Govindasamy, | |
| Address | No.63, Drowpatti Amman Kovil Street, | |
| | Thiruvakkarai Village, Vanur Taluk, | |
| | Villupuram District – 604 304 | |
| Status | Proprietor | |

| | Proposed Quarries | | | | | | |
|-----------|---------------------------|----------------------|---------|--------------|--|--|--|
| Code | Name of the Owner | S.F. No/ | Extent | Status | | | |
| | | Village | (ha) | | | | |
| P1 | C Ariunan | 16/6,16/7,16/9,16/10 | 2.10.5 | Proposed | | | |
| F1 | G.Arjunan | Thollamur | 2.10.5 | Area | | | |
| P2 | Sri Santhosh Blue Metals | 8/1B, 8/2 | 2.06.0 | Applied Area | | | |
| 12 | SII Santiosii Diue Metais | Thollamur | 2.00.0 | Applied Alea | | | |
| | | 29/2, 29/3, 30/4, | | | | | |
| P3 | K.Gnansekaran | 30/9, 30/12 ,30/13 | 2.33.5 | Applied Area | | | |
| | | Thollamur | | | | | |
| | | Existing Quarries | | | | | |
| | | 1/3A, 12/3, 12/5B1 | | 16.08.2018 | | | |
| E1 | V. Sadaiyappan | Thollamur | 3.57.0 | to | | | |
| | | Thomamur | | 15.08.2023 | | | |
| | | 26/1 | | 16.08.2018 | | | |
| E2 | G. Raja | Thollamur | 2.42.5 | to | | | |
| | | monunu | | 15.08.2023 | | | |
| | | 11/4A2, 15/2, 15/3A, | | 27.08.2018 | | | |
| E3 | K.Balamurugan | 15/3B, 15/4 | 2.12.0 | to | | | |
| | | Thollamur | | 26.08.2023 | | | |
| | | 16/11, 16/12, 17/1, | | 07.03.2022 | | | |
| E4 | V.Ramesh | 18/3B | 3.53.0 | to | | | |
| | | Thollamur | | 06.03.2027 | | | |
| | Total Clust | ter Extent | 18.14.5 | | | | |

Table 1.2 Details of Quarries within the Cluster Area of 500 m Radius

Source:

DD Letter - Rc.No.A/G&M/334/2022, Dated:21.12.2022.

Note: Cluster area is calculated as per MoEF & CC Notification – S.O. 2269 (E) Dated: 01.07.2016.

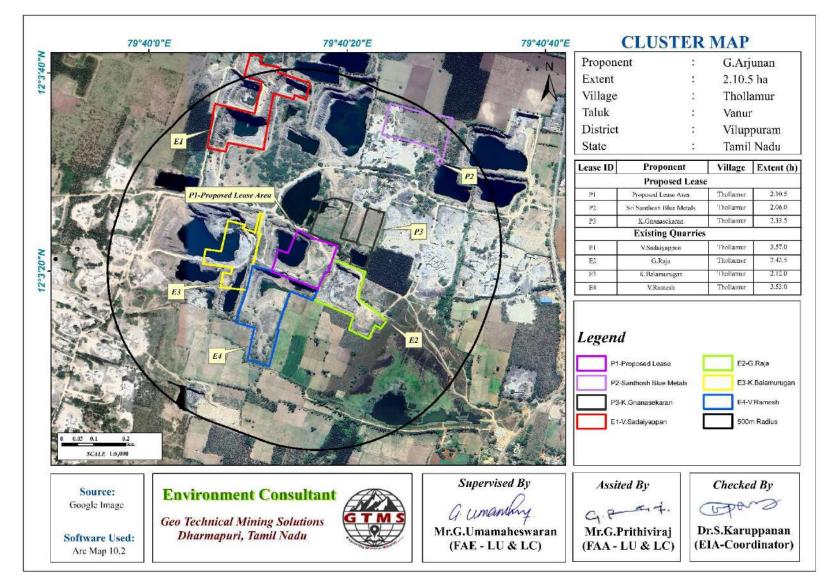


Figure 1.1 Google earth image showing 500m radius limits and the proposed project and existing quarries within the limit

CHAPTER II PROJECT DESCRIPTION

The proposed project deals with excavation of rough stone and gravel, which is primarily used, in construction projects. The method adopted for rough stone and gravel excavation is a manual open cast mining method involving formation of benches with 5 m height and 5 m width and secondary blasting. The proposed project area is located between latitudes from 12°3'18.23"N to 12°3'24.14"N and from longitudes from 79°40'12.36"E to 79°40'19.01"E in Thollamur Village, Vanur Taluk, Villupuram District, the project site is a Patta land with the extent of 2.10.50 ha leased for the project proponent, Mr. G. Arjunan. The proponent had applied for quarry lease on 23.08.2022 to extract rough stone and gravel obtained the precise area communication letter issued by Department of Geology and Mining, Villupuram vide Rc.No.A/G&M/334/2022, dated:21.12.2022. Based on the precise area communication letter, mining plan was prepared. The mining plan thus prepared was approved by Deputy Director of Geology and Mining, Villupuram Rc.No.A/G&M/334/2022, dated:05.01.2023.

According to the approved mining plan, about 266415 m³ of rough stone and 114764 m³ gravel will be mined up to the depth of 45 m BGL in five years. To achieve the estimated production, 4 Jack Hammers, 1 compressor, 1 excavator with bucket/rock breaker, and 10 tippers will be deployed. To operate the machineries and to break the rough stone to preferred dimension, about 24 persons will be employed. At the end of the quarry life, the dimension of the ultimate pit will be 76 m*125 m*45 m and about 1.46.92 ha of land is unutilized. Whereas, at the end of the mine life, about 1.60.0 ha of land will have been quarried; about 0.27.0 ha of land will be used for green belt development and the rest will be used for road and infrastructures.

The Final mine closure plan shows that about **Rs.715700** capital cost with the annual recurring cost of **Rs.63150** will be spent towards mine closure.

| Pillar ID | Latitude | Longitude | Pillar ID | Latitude | Longitude |
|-----------|---------------|---------------|-----------|---------------|---------------|
| 1 | 12° 3'22.55"N | 79°40'19.01"E | 8 | 12° 3'22.55"N | 79°40'19.01"E |
| 2 | 12° 3'21.17"N | 79°40'18.52"E | 9 | 12° 3'22.18"N | 79°40'13.02"E |
| 3 | 12° 3'19.83"N | 79°40'18.02"E | 10 | 12° 3'21.83"N | 79°40'14.03"E |

 Table 2.1 Corner Geographic Coordinates of Proposed Project

| 4 | 12° 3'19.90"N | 79°40'17.81"E | 11 | 12° 3'24.14"N | 79°40'15.00"E |
|---|---------------|---------------|----|---------------|---------------|
| 5 | 12° 3'18.23"N | 79°40'17.05"E | 12 | 12° 3'23.89"N | 79°40'15.62"E |
| 6 | 12° 3'19.46"N | 79°40'13.76"E | 13 | 12° 3'23.40"N | 79°40'16.35"E |
| 7 | 12° 3'19.96"N | 79°40'12.36"E | | | |

Table 2.2 Site Connectivity to the Project Area

| Nearest Roadways | SH-136 (Mayilam – Pondicherry) | 1.0 Km N |
|-------------------------|--------------------------------|--------------|
| Nearest Town | Vanur | 7.60 km SE |
| Nearest Railway Station | Mailam | 13.79 km NW |
| Nearest Airport | Pondicherry | 18.29 km SE |
| | Chennai | 117.46 km NE |
| Nearest seaport | Chennai | 18.4 km NW |
| | Karasanur | 1.31 km N |
| NT (11 | Parangani | 2.30 km E |
| Nearest village | Thollamur | 0.75 km SE |
| | Eraiyur | 2.54 km W |

2.3 DETAILS OF RESERVES

Reserves were calculated using cross-section method after leaving the safety distance as shown in Figure 2.2. Details of resources and reserves of the project are given in Table 2.3.

 Table 2.3 Estimated Resources and Reserves of the Project

| Resource Type | Rough Stone in m ³ | Gravel in m ³ |
|--|-------------------------------|--------------------------|
| Geological Resource in m ³ | 9550220 | 163980 |
| Mineable Reserves in m ³ | 266415 | 114764 |
| Proposed production for 5 years m ³ | 266415 | 114764 |

Based on the year wise development and production plan and sections, as shown in Figures 2.3 & 2.3a, the year wise production results are given in Table 2.4.

| Year | Rough Stone in (m ³) | Gravel in (m ³) |
|-------|----------------------------------|-----------------------------|
| Ι | 5540 | 114764 |
| II | 71400 | |
| III | 68505 | |
| IV | 67540 | |
| V | 53430 | |
| Total | 266415 | 114764 |

Table 2.4 Year-Wise Production Details

2.3 LAND USE PATTERN

Land use and land cover information for the proposed project site has been given in Table 2.5.

| Table 2.5 Land use data at p | resent during scheme | of mining and at | the end of mine life |
|------------------------------|----------------------|---------------------|----------------------|
| Table 2.5 Dana use uata at p | county during scheme | c or mining, and at | the chu of mine me |

| Description | Present Area (ha) | Area at the end of life of quarry (ha) |
|--------------------------|-------------------|--|
| Area under quarry | 0.63.58 | 1.60.0 |
| Infrastructure | Nil | 0.02.0 |
| Roads | Nil | 0.03.0 |
| Green Belt & Dump | Nil | 0.27.0 |
| Drainage & Settling Tank | Nil | 0.04.5 |
| Unutilized area | 1.46.92 | 0.14.0 |
| Total | 2.10.5 | 2.10.5 |

Source: Approved mining plan

2.4 METHOD OF MINING

The quarrying operation is proposed to be carried out by opencast semi mechanized mining method involving drilling, blasting, and formation of benches. Machineries proposed for this project have been given in Table 2.6.

2.5 PROPOSED MACHINERY DEPLOYMENT

List of machineries proposed for the quarrying operation is given in Table 2.6.

| S. No. | Туре | No of Unit | Capacity | Make | Motive Power |
|--------|-------------------------------|---------------|-----------|------|--------------|
| 1 | Jack Hammers | 4 | Hand held | - | Diesel Drive |
| 2 | Compressor | 1 | Air | - | Diesel Drive |
| 3 | Excavator | 1 | - | - | Diesel Drive |
| | Haulage & Transport Equipment | | | | |
| 4 | Tipper | 10 | - | - | Diesel Drive |

 Table 2.6 Proposed Machinery Deployments

| Table 2.7 Conceptual Diasting I | |
|-------------------------------------|-----------|
| Blasthole Diameter (D) in mm | 32 |
| Burden (B) in m | 1.5 |
| Spacing (S) in m | 1.30 |
| Subdrill in m | 0.45 |
| Charge length (C) in m | 0.64 |
| Stemming | 1.5 |
| Hole Length (L) in m | 2.6 |
| Bench Height (BH) in m | 2.1 |
| Mass of explosive/hole in g | 400 |
| Stemming material size in mm | 3.2 |
| Burden stiffness ratio | 1.43 |
| Blast volume/hole in m3 | 4.16 |
| Production of rough stone/day in m3 | 197 |
| Number of blastholes/day | 47 |
| Blasthole pattern | Staggered |
| Mass of explosive /day in kg | 19 |
| Powder factor in kg/m3 | 0.10 |
| Loading density | 0.63 |
| Type of explosives | Slurry |
| Diameter of packaging in mm | 25 |
| Initiation system | NONEL |
| Fly rock distance in m | 19 |
| | |

Table 2.7 Conceptual Blasting Design

Table 2.8 Fuel Requirement Details

| Fuel Requirement for Excavator | | | | | |
|--|--------------------------|----------------------|--------------|--|--|
| Details | Rough Stone | Gravel | Total Diesel | | |
| | (507019 m ³) | (4118 m^3) | (litre) | | |
| Average Rate of Fuel Consumption (l/hr) | 16 | 10 | | | |
| Working Capacity (m ³ /hr) | 20 | 60 | | | |
| Time Required (hours) | 13321 | 1913 | | | |
| Total Diesel Consumption for 5 years (litre) | 213132 | 19127 | 232259 | | |
| Fuel Requirement | t for Compresso | r | | | |
| Average Rate of Fuel Consumption/hole | 0.4 | | | | |
| (litre) | | | | | |
| Number of Drillholes/day | 47 | | | | |
| Total Diesel Consumption for 5 years (litre) | 25380 | | 25380 | | |
| Fuel Requirem | ent for Tipper | | | | |

| Average Rate of Fuel Consumption/Trip | 20 | 20 | | | | | | |
|---|--------|--------|---------|--|--|--|--|--|
| (litre) | | | | | | | | |
| Carrying Capacity in m ³ | 6 | 6 | | | | | | |
| Number of Trips / days | 33 | 14 | | | | | | |
| Number of Trips / 5 years | 44403 | 19127 | | | | | | |
| Total Diesel Consumption for 5 years (litre) | 888050 | 382547 | 1270597 | | | | | |
| Total Diesel Consumption by Excavator, Compressor and Tipper1528236 | | | | | | | | |

 Table 2.9 Capital Requirement Details

| S. No. | Description | Cost (Rs.) |
|--------|--------------------|-------------|
| 1 | Fixed Asset Cost | 14,00,000 |
| 2 | Machinery cost | 15,00,000 |
| 3 | EMP Cost | 33,60,000 |
| | Total Project Cost | 62,60,000/- |

2.5 CONCEPTUAL MINE CLOSURE PLAN

- Mine closure is a process of returning a disturbed site to its natural state for other productive uses to minimize adverse effects on the environment or threats to humans' health and safety.
- The objective of the mine closure plan is to transform quarries to be physically safe to humans and animals, geo-technically stable, geo-chemically non-polluting, and noncontaminating.
- At the end of mining life, the mine pit will act as an artificial reservoir for collecting rain water and will help to meet the water demand during drought season.
- After mine closure, the greenbelt will be developed along the safety barrier and over top benches. Water from the pit will be used to the greenbelt development and maintenance. Budgetary provision for mine closure is provided in Table 2.7.

| Activity | Capital Cost | Recurring Cost/Annum |
|--|--------------|-------------------------|
| 421 plants inside the lease area | 84200 | 12630 |
| 632 plants outside the lease area | 189450 | 18945 |
| Wire Fencing (2.10.5 ha) | 421000 | 21050 |
| Renovation of Garland Drain (2.10.5 ha) | 21050 | 10525 |
| Total | 715700 | 63150 |

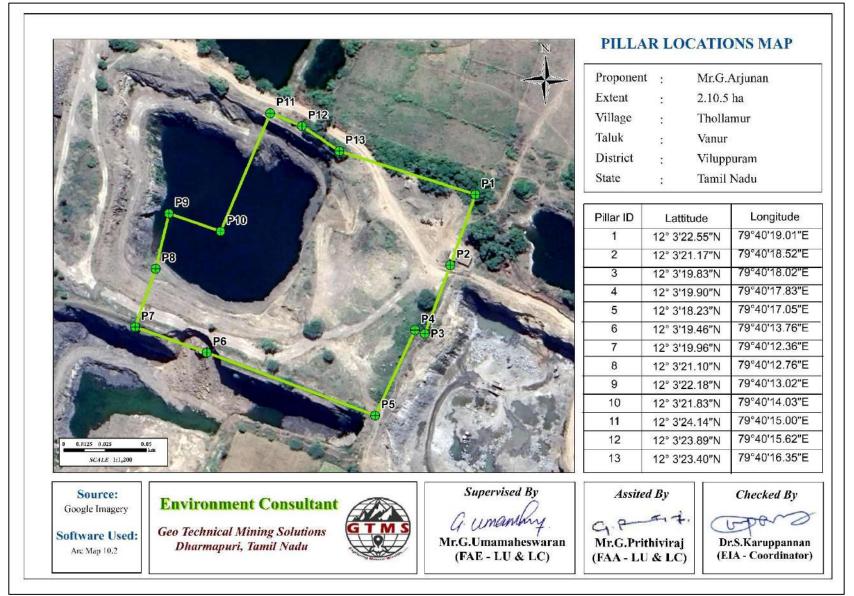


Figure 2.1 Google Earth Image Showing Lease Area with Pillars

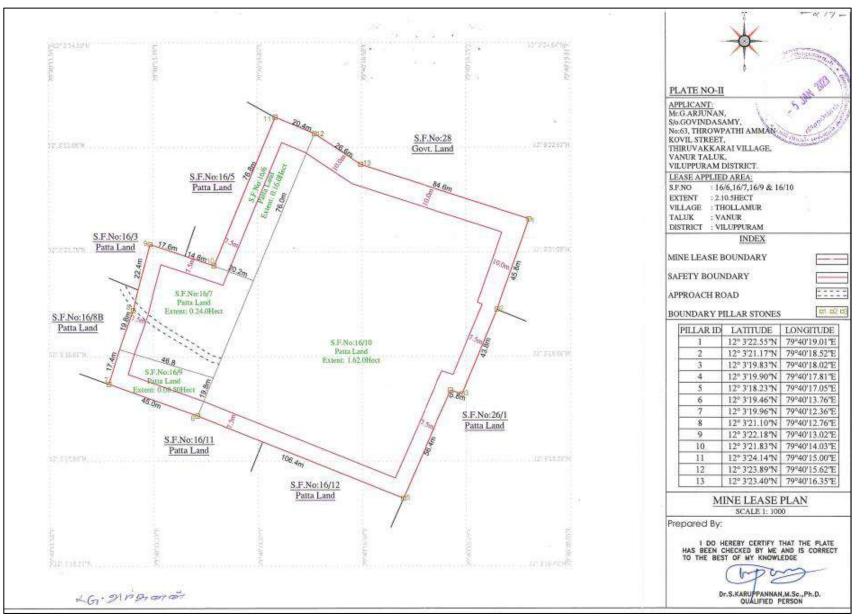


Figure 2.2 Mine Lease Plan

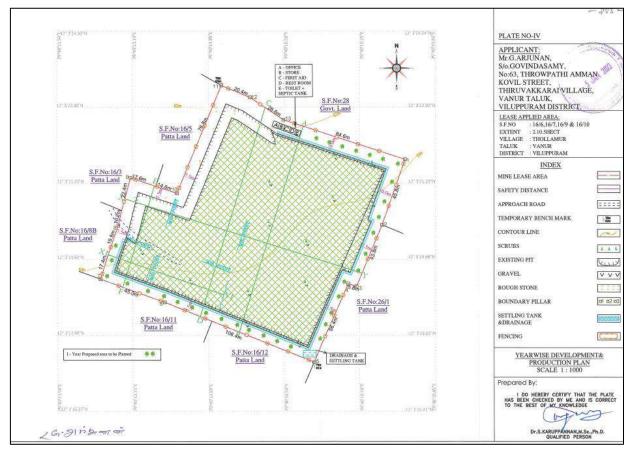


Figure 2.3 Yearwise Development and Production Plan




Figure 2.3a Yearwise Development and Production Plan Sections

CHAPTER III

DESCRIPTION OF THE ENVIRONMENT

3.0 INTRODUCTION

Field monitoring studies were carried out to evaluate the existing environmental condition of the project site during **March through May**, 2023 as per CPCB guidelines. Environmental baseline data were collected by an NABL accredited and MoEF notified Excellence Laboratory for the environmental attributes including soil, water, noise, air and by FAEs for ecology and biodiversity, traffic, and socio-economy.

3.1 LAND ENVIRONMENT

Land use pattern of the area of 5 km radius was studied using Sentinel II imagery. LULC types and their extent are given in Table 3.1.

| S. No. | Classification | Area (ha) | Area (%) |
|--------|--------------------------------|-----------|----------|
| 1 | Barren Rocky / stony waste | 277.75 | 3.65 |
| 2 | Crop land | 3625.77 | 47.65 |
| 3 | Dense Forest | 717.98 | 9.44 |
| 4 | Land with or without scrub | 329.27 | 4.33 |
| 5 | Mining / Industrial wastelands | 113.19 | 1.49 |
| 6 | Plantations | 2021.47 | 26.57 |
| 7 | Settlement | 172.03 | 2.26 |
| 8 | Water bodies | 351.48 | 4.62 |
| | Total | 7608.93 | 100 |

Table 3.1 Land Use / Land Cover Statistics for the Area of 5 km Radius

Source: Sentinel II Satellite Imagery

3.2 SOIL ENVIRONMENT

Seven locations were selected for soil sampling based on soil types, vegetative cover, and industrial & residential activities including infrastructure facilities. The physical and chemical characteristic results of soil samples are provided below.

Physical Characteristics

The soil samples in the study area show loamy textures varying between sandy loam, silty loam and silty clay. pH of the soil varies from 6.7 to 7.4 indicating slightly acidic to slightly alkaline nature. Electrical conductivity of the soil varies from 225 to 261μ s/cm. Bulk density ranges between 1.11 and 1.42 g/cm³.

Chemical Characteristics

Magnesium ranges between 22.56 and 43.22 %. Chlorides ranges between 137 and 156 %. Potassium ranges between 19.34 and 32.9 %. Calcium ranges between 110 and 166 mg/kg. Organic matter content ranges between 1.34 and 1.58 %.

3.3 WATER ENVIRONMENT

Surface Water

Sangarabarani River and Ilvampattu Lake are the Two prominent surface water resources present in the study area. These are ephemeral in nature, which convey water only after rainfall events. The proposed project area is located 4.14 km SW of Sangarabarani River and 3.70 km NE of Ilvampattu lake Lake, as shown in Table 3.5 and Figure 3.4. Two surface water samples, known as SW01 and SW02 were collected from the two surface water bodies to assess the baseline water quality. Table 3.6 summarizes surface water quality data of the two samples. Results for surface water samples in the Table 3.6 indicate that the physical, chemical and biological parameters, and heavy metals are within permissible limits in comparison with standards of IS10500:2012.

Ground Water Resources

Groundwater in the study area occurs in the crystalline rocks of Archaean age and Recent alluvium. The movement of the groundwater is controlled by the intensity of weathering and fracturing of crystalline rocks. Dug wells and bore wells are the most common ground water abstraction structures in the area. However, in dry season, people in the study area heavily rely on bore wells for their domestic and agriculture purpose.

Four groundwater samples, known as OW01, OW02, BW01 and BW02 were collected from bore wells and analyzed for physico-chemical conditions, heavy metals and bacteriological contents in order to assess baseline quality of ground water. Ground water sampling locations and their distance and direction from the lease area are provided in Table 3.5 and the spatial occurrence of water sampling locations is shown in Figure 3.4. Table 3.6 summarizes ground water quality data of the seven samples.

Results for ground water samples in the Table 3.6 indicate that the physical, chemical and biological parameters, and heavy metals are within permissible limits in comparison with standards of IS10500:2012.

Groundwater Levels and Flow Direction

Data regarding groundwater elevations were collected from 9 open wells and 9 bore wells at various locations within 2 km radius around the proposed project sites for the period

from October through December, 2022 (Post Monsoon Season) and from March through May, 2023 (Pre-Monsoon Season). Average depths to the static water table in open wells range from 7.97 to 8.53 m BGL in post monsoon and from 12.43 to 13.47 m BGL in pre monsoon. The bore well data thus collected onsite are provided in Tables 3.9 and 3.10. The average depths to static potentiometric surface in bore wells for the period of October through December 2022 (Post-Monsoon Season) vary from 55.87 to 58.20 m and from 61.30 to 67.17 m for the period of March through May, 2023 (Pre-Monsoon Season). The groundwater flow studies indicate that in the two monsoon seasons groundwater flows towards the bore well number 6 located in SE direction of the proposed project site.

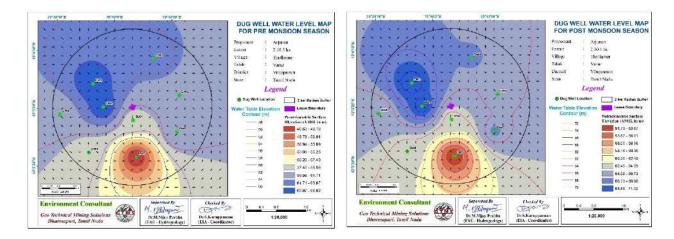


Figure 3.1 Open well static groundwater elevation map showing the direction of groundwater flow during pre-monsoon season

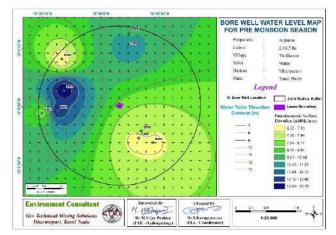


Figure 3.3 Borewell static groundwater elevation map showing the direction of groundwater flow during pre-monsoon season Figure 3.2 Open well static groundwater elevation map showing the direction of groundwater flow during post-monsoon season

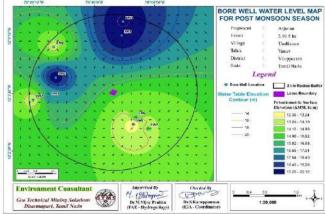


Figure 3.4 Borewell static groundwater elevation map showing the direction of groundwater flow during post-monsoon season

3.4 AIR ENVIRONMENT

The existing ambient air quality of the area is important for evaluating the impact of mining activities on the ambient air quality. The baseline studies on air environment include identification of specific air pollutants and their existing levels in ambient air. The ambient air quality in the study area of 5 km radius around the proposed quarry sites provides the baseline ambient air quality information.

Ambient Air Quality

As per the monitoring data, $PM_{2.5}$ ranges from 14.7 µg/m³ to 19.0µg/m³; PM_{10} from 32.0µg/m³ to 37.5µg/m³; SO₂ from 6.4 µg/m³ to 9.5 µg/m³; NO_x from 11.5 µg/m³ to 18.5µg/m³. The concentration levels of the pollutants fall within the acceptable limits of NAAQS prescribed by CPCB.

3.5 NOISE ENVIRONMENT

The Noise level in core zone was 45.6 dB (A) Leq during day time and 38.4dB (A) Leq during night time. Noise levels recorded in buffer zone during day time varied from 37.8 to 45.3dB (A) Leq and during night time from 28.4 to 38.8dB (A) Leq. Thus, the noise level for industrial and residential area meets the requirements of CPCB.

3.6 BIOLOGICAL ENVIRONMENT

An ecological survey was conducted to collect the baseline data regarding flora and fauna in the study area of 10 km radius. Data were also collected from different sources, i.e., government departments such as District Forest Office, Government of Tamil Nadu. On the basis of onsite observations as well as forest department records the checklist of flora and fauna was prepared.

3.7 SOCIO ECONOMIC ENVIRONMENT

Socio-economic study is an essential part of environmental study. It is a measure of an individual's or family's or group of people's economic and social position based on education, income, health, and occupation. Socio-economic most important determinant of livelihoods as levels of knowledge, skill and income conditions which mean for their living. People from one income group to another consumption power is also differ among income groups of population This will help in visualizing and predicting the possible impact depending upon the nature and magnitude of the project.

It is expected that the socio-economic status of the area will substantially improve because of this proposed project. As the proposed project will provide direct and indirect employment and improve the infrastructural facilities in that area, thus leading to the improvement of their standard of living.

3.8 TRAFFIC DENSITY

| Station Code | Road Name | Distance and Direction | Type of Road | |
|--------------|-----------------------------------|---------------------------|--------------------------------------|--|
| TS1 | Village road | 0.87 km-SE | Village road | |
| TS2 | Mailam to Pondicherry (SH-136) | 1.12 km-NE | Mailam to Pondicherry (SH-136) | |

Table 3.2 Traffic Survey Locations

Source: On-site monitoring by GTMS FAE & TM

| Table 3.3 Existing Traffic Volume | | | | | | | | | |
|-----------------------------------|-----|-----|-----|-----|--------------|-----|-----------|--|--|
| Station code | HMV | | LMV | | 2/3 Wheelers | | Total PCU | | |
| | No | PCU | No | PCU | No | PCU | Total FCU | | |
| TS1 | 80 | 240 | 44 | 44 | 110 | 55 | 339 | | |
| TS2 | 146 | 438 | 54 | 54 | 127 | 64 | 556 | | |

Source: On-site monitoring by GTMS FAE & TM

3.9 SITE SPECIFIC FEATURES

Table 3.4 Details of Environmentally Sensitive Ecological Features in the Study Area

| SI. No | Sensitive Ecological Features | Name | Areal Distance in km from cluster |
|-----------|---|--|--------------------------------------|
| 1 | National Park / | None | Nil within 10 km radius |
| 1 | Wild life Sanctuaries | None | Nil within 10 km radius |
| | | Melkondai R. F | 13.36 km W |
| 2 | Reserve Forest | Sevur R. F | 20.4 km NE |
| 2 | Reserve Porest | Kumalampattu R. F | 15.83 km NE |
| | | Karai R. F | 28.3 km W |
| 3 | Lakes/Reservoirs/ Dams/Streams/Rivers | Sangarabarani River | 4.8 km S |
| 4 | Tiger Reserve/Elephant Reserve/ Biosphere Reserve | None | Nil within 10 km radius |
| 5 | Critically Polluted Areas | None | Nil within 10 km radius |
| 6 | Mangroves | None | Nil within 10 km radius |
| 7 | Mountains/Hills | None | Nil within 10 km radius |
| 8 | Notified Archaeological Sites | National Fossil wood park Thiruvakkarai | 4.3km SSW |
| 9 | Industries/ Thermal Power Plants | None | Nil within 10 km radius |
| 10 | Defence Installation | None | Nil within 10 km radius |

CHAPTER IV

ANTICIPATED ENVIRONMENTAL IMPACTS AND MITIGATION MEASURES 4.0 INTRODUCTION

In order to maintain the environmental commensuration with the mining operation, it is essential to undertake studies on the existing environmental scenario and assess the impact on different environmental components. This would help in formulating suitable management plans sustainable resource extraction

4.1 LAND ENVIRONMENT

Anticipated Impact

- Permanent or temporary change on land use and land cover.
- Change in topography of the mine lease area will change at the end of the life of the mine.
- Problems to agricultural land and human habitations due to dust, and noise caused by movement of heavy vehicles
- Degradation of the aesthetic environment of the core zone due to quarrying.
- Soil erosion and sediment deposition in the nearby water bodies due to earthworks during the rainy season
- Siltation of water course due to wash off from the exposed working area.

Mitigation Measures

- The mining activity will be gradual confined in blocks and excavation will be undertaken progressively along with other mitigate measures like phase wise development of greenbelt etc.
- Construction of garland drains all around the quarry pits and construction of check dam at strategic location in lower elevations to prevent erosion due to surface runoff during rainfall and also to collect the storm water for various uses within the proposed area.
- Green belt development along the boundary within safety zone. The small quantity of water stored in the mined-out pit will be used for greenbelt
- Thick plantation will be carried out on unutilized area, top benches of mined out pits, on safety barrier, etc.,
- At conceptual stage, the land use pattern of the quarry will be changed into Greenbelt area and temporary reservoir.
- In terms of aesthetics, natural vegetation surrounding the quarry will be retained (such as in a buffer area i.e., 7.5 m safety barrier and other safety provided) so as to help minimize dust emissions.

Proper fencing will be carried out at the conceptual stage, Security will be posted round the clock, to prevent inherent entry of the public and cattle.

4.2 SOIL ENVIRONMENT

No top soil is produced during the project operation. However, some of the important common mitigation measures is provided below.

Anticipated Impact

Following impacts are anticipated due to mining operations:

- Removal of protective vegetation cover
- Exposure of subsurface materials which are unsuitable for vegetation establishment.

Mitigation Measures

- Run-off diversion Garland drains will be constructed around the project boundary to prevent surface flows from entering the quarry works areas and will be discharged into vegetated natural drainage lines, or as distributed flow across an area stabilised against erosion.
- Sedimentation ponds Run-off from working areas will be routed towards sedimentation ponds. These trap sediment and reduce suspended sediment loads before runoff is discharged from the quarry site. Sedimentation ponds should be designed based on runoff, retention times, and soil characteristics. There may be a need to provide a series of sedimentation ponds to achieve the desired outcome.
- Retain vegetation Retain existing or re-plant the vegetation at the site wherever possible.
- Monitoring and maintenance Weekly monitoring and daily maintenance of erosion control systems so that they perform as specified specially during rainy season.

4.3 WATER ENVIRONMENT

Anticipated Impact

The major sources of water pollution normally associated due to mining and allied operations are:

- ✤ Generation of waste water from vehicle washing.
- ✤ Washouts from surface exposure or working areas
- Domestic sewage
- Disturbance to drainage course in the project area
- Mine Pit water discharge
- Increase in sediment load during monsoon in downstream of lease area

- This being a mining project, there will be no process effluent. Waste from washing of machinery may result in discharge of oil & grease, suspended solids.
- ✤ The sewage from soak pit may percolate to the ground water table and contaminate it.
- ✤ Surface drainage may be affected due to Mining
- As the proposed project acquires 4.0 KLD of water from water vendors, it will not extract water by developing abstraction structures in the lease area. Therefore, the project will not deplete aquifer beneath the lease area.

Mitigation Measures

- Garland drainage system and settling tank will be constructed along the proposed mining lease area. The garland drainage will be connected to settling tank and sediments will be trapped in the settling tanks and only clear water will be discharged to the natural drainage
- Rainwater from the mining pits will be collected in sump and will be allowed to store and pumped out to surface settling tank of 15 m x 10 m x 3 m to remove suspended solids if any. This collected water will be judiciously used for dust suppression and such sites where dust likely to be generated and for developing green belt. The proponent will collect and judicially utilize the rainwater as part of rainwater harvesting system
- Benches will be provided with inner slopes and through a system of drains and channels, rain water will be allowed to descent into surrounding drains to minimize the effects of erosion and water logging arising out of uncontrolled descent of water
- The water collected will be reused during storm for dust suppression and greenbelt development within the mines
- Interceptor traps/oil separators will be installed to remove oils and greases. Water from the tipper wash-down facility and machinery maintenance yard will be passed through interceptor traps/oil separators prior to its reuse
- Flocculating or coagulating agents will be used to assist in the settling of suspended solids during monsoon seasons
- Periodic (every 6 month once) analysis of ground water quality of quarry pit water and ground water of nearby villages will be conducted
- Domestic sewage from site office and urinals/latrines provided in ML is discharged in septic tank followed by soak pits

- Waste water discharge from mine will be treated in settling tanks before using for dust suppression and tree plantation purposes
- ◆ De-silting will be carried out before and immediately after the monsoon season
- Regular monitoring (once every 6 months) and analysing the quality of water in open well, bore wells and surface water.

4.4 AIR ENVIRONMENT

Anticipated Impact

Anticipated increase of the air pollutants due to quarrying activities have been predicted using AERMOD software and the results shown in Tables 4.1 to 4.4 will be used in providing mitigation measures.

| Q | core) | r | concer | PM 2.5 concentrations(µg/m ³) | | | e of 6) | ICe |
|------------|------------------------------|-----------|----------|--|-------|---|----------------------------|-----------------|
| Station ID | Distance to core area(km) | Direction | Baseline | Predicted | Total | Comparison against air quality standard (60 μg/m ³) | Magnitude of change (%) | Significance |
| AAQ1 | | | 21.0 | 13.0 | 34.0 | | 61.67 | |
| AAQ2 | 2.78 | S | 15.7 | 1 | 16.7 | | 6.37 | |
| AAQ3 | 5.16 | SSW | 14.4 | 0 | 14.4 | ard | 0.00 | ant |
| AAQ4 | 1.47 | W | 18.7 | 0.5 | 19.2 | Below standard | 2.67 | Not significant |
| AAQ5 | 4.83 | NW | 16.9 | 0 | 16.9 | S MC | 0.00 | sign |
| AAQ6 | 3.98 | SE | 13.7 | 5 | 18.7 | Bel | 36.50 | Not |
| AAQ7 | 4.17 | NE | 14.3 | 1 | 15.3 | 1 | 6.99 | |
| AAQ8 | 3.74 | NNE | 19.1 | 0.5 | 19.6 |] | 2.62 | |

Table 4.1 Incremental and Resultant PM_{2.5}

Table 4.2 Incremental and Resultant PM10

| D | to core (m) | ion | PM 10 Concentrations(µg/m ³) | | | parison nst air ality ndard µg/m ³) | de of (%) | ance |
|---------|---------------------------|-----------|---|-----------|-------|--|------------------------|--------------|
| Station | Distance to c area(km) | Direction | Baseline | Predicted | Total | Comparison against air quality standard (100 µg/m ³) | Magnitude change (% | Significance |
| AAQ1 | | | 39.3 | 8.95 | 48.25 | rd | 22.77 | |
| AAQ2 | 2.78 | S | 34.6 | 0.5 | 35.1 | Below standard | 1.45 | Not |
| AAQ3 | 5.16 | SSW | 34.5 | 0 | 34.5 | B | 0.00 | |

| AAQ4 | 1.47 | W | 36.7 | 0 | 36.7 | 0.00 |
|------|------|-----|------|-----|------|-------|
| AAQ5 | 4.83 | NW | 33.6 | 0 | 33.6 | 0.00 |
| AAQ6 | 3.98 | SE | 29.9 | 5 | 34.9 | 16.72 |
| AAQ7 | 4.17 | NE | 32.4 | 0.5 | 32.9 | 1.54 |
| AAQ8 | 3.74 | NNE | 37.4 | 0.5 | 37.9 | 1.34 |

Table 4.3 Incremental & Resultant SO₂

| | e | SO ₂ concentrations(µg/m ³) | | | | inst | inge | |
|------------|-------------------------------|--|----------|-----------|-------|--|----------------------------|-----------------|
| Station ID | Distance to core area (km) | Direction | Baseline | Predicted | Total | Comparison against air quality standard (80 µg/m ³) | Magnitude of change (%) | Significance |
| AAQ1 | | | 9.2 | 4.43 | 13.63 | | 48.15 | |
| AAQ2 | 2.78 | S | 7.5 | 0.5 | 8 | | 6.67 | |
| AAQ3 | 5.16 | SSW | 7.6 | 0 | 7.6 | ard | 0.00 | ant |
| AAQ4 | 1.47 | W | 9.3 | 0 | 9.3 | Below standard | 0.00 | Not significant |
| AAQ5 | 4.83 | NW | 8.1 | 0 | 8.1 | s mo | 0.00 | t sig |
| AAQ6 | 3.98 | SE | 6.5 | 1 | 7.5 | Bel | 15.38 | No |
| AAQ7 | 4.17 | NE | 7.4 | 0.5 | 7.9 | | 6.76 | |
| AAQ8 | 3.74 | NNE | 8.1 | 0 | 8.1 | | 0.00 | |

Table 4.4 Incremental & Resultant NOx

| | G | | NO _x co | ncentrat | tions(µg/m ³) | nst | nge | |
|------------|-------------------------------|-----------|--------------------|-----------|---------------------------|--|----------------------------|-----------------|
| Station ID | Distance to core area (km) | Direction | Baseline | Predicted | Total | Comparison against Air quality standard (80 µg/m ³) | Magnitude of change (%) | Significance |
| AAQ1 | | | 18.2 | 6.18 | 24.38 | | 33.96 | |
| AAQ2 | 2.78 | S | 15.6 | 0.5 | 16.1 | | 3.21 | |
| AAQ3 | 5.16 | SSW | 16.0 | 0 | 16 | ldard | 0.00 | cant |
| AAQ4 | 1.47 | W | 17.1 | 0 | 17.1 | stan | 0.00 | gnifi |
| AAQ5 | 4.83 | NW | 16.2 | 0 | 16.2 | Below standard | 0.00 | Not significant |
| AAQ6 | 3.98 | SE | 13.4 | 1 | 14.4 | Bč | 7.46 | Z |
| AAQ7 | 4.17 | NE | 14.2 | 0.5 | 14.7 | | 3.52 | |
| AAQ8 | 3.74 | NNE | 15.7 | 0.5 | 16.2 | | 3.18 | |

The values of cumulative concentration i.e., background + incremental concentration of pollutant in all the receptor locations are still within the prescribed NAAQ limits without effective mitigation measures. By adopting suitable mitigation measures, the pollutant levels in the atmosphere can be controlled further.

Mitigation Measures

Drilling

To control dust at source, wet drilling will be practiced. Where there is a scarcity of water, suitably designed dust extractor will be provided for dry drilling along with dust hood at the mouth of the drill-hole collar.

Advantages of Wet Drilling

- In this system dust gets suppressed close to its formation. Dust suppression becomes very effective and the work environment will be improved from the point of view of occupational comfort and health
- ♦ Due to dust free atmosphere, the life of engine, compressor etc., will be increased
- The life of drill bit will be increased
- The rate of penetration of drill will be increased. Due to the dust free atmosphere visibility will be improved resulting in safer working conditions.

Blasting

- Suitable time of blasting will be chosen according to the local conditions and water will be sprinkled on blasting face.
- Blasting will be avoided when temperature inversion is likely to occur and strong wind blows towards residential areas.
- Controlled blasting will be carried out using suitable explosive charge and short delay detonators, adequate stemming of holes at collar zone.
- Blasting will be restricted to a particular time of the day i.e., at the time of lunch hours.
- ✤ Before loading of material water will be sprayed on blasted material.
- ◆ Dust mask will be provided to the workers and their use will be strictly monitored.

Haul Road and Transportation

- Water will be sprinkled on haul roads twice a day to avoid dust generation during transportation
- Transportation of material will be carried out during day time and material will be covered with tarpaulin
- The speed of tippers plying on the haul road will be limited to < 20 km/hr to avoid generation of dust</p>

- ♦ Water sprinkling on haul roads and loading points will be carried out twice a day
- Main source of gaseous pollution will be from vehicle used for transportation of mineral; therefore, weekly maintenance of machines improves combustion process and reduces pollution
- ✤ The un-metaled haul roads will be compacted weekly before being put into use
- Overloading of tippers will be avoided to prevent spillage
- ✤ It will be ensured that all transportation vehicles carry a valid PUC certificate
- ✤ Haul roads and service roads will be graded to clear accumulation of loose materials.

Green Belt

- Planting of trees all along main mine haul roads and regular grading of haul roads will be practiced to prevent the generation of dust due to movement of tractors/tippers
- Green belt of adequate width will be developed around the project site

Occupational Health

- ◆ Dust mask will be provided to the workers and their use will be strictly monitored
- Annual medical checkups, trainings and campaigns will be arranged to ensure awareness about importance of wearing dust masks among all mine workers and tipper drivers
- Ambient air quality monitoring will be conducted every six months to assess effectiveness of mitigation measures proposed

4.5 NOISE ENVIRONMENT

Anticipated Impact

| Noise Monitoring Location | Distance From Project Site(m) | Baseline Noise Level (dBA)m During Day Time | Predicted Noise Level(dBA) | Total(dBA) |
|------------------------------|--|---|--------------------------------------|------------|
| Arjunan Core | 100 | 45.6 | 57.16 | 57.45 |
| Thollamur | 870 | 40.4 | 38.37 | 42.51 |
| Kadagampattu | 2780 | 41.2 | 28.28 | 41.42 |
| Kodukkur | 5160 | 41.6 | 22.91 | 41.66 |
| Eraiyur | 1480 | 45.3 | 33.75 | 45.59 |
| Konamangalam | 4960 | 37.8 | 23.25 | 37.95 |
| Ranganathapuram | 3960 | 45.2 | 25.21 | 45.24 |
| Semangalam | 4160 | 40.6 | 24.78 | 40.71 |
| Kunnam | 3720 | 41.5 | 25.75 | 41.61 |
| NAAQ Standards | Industrial Da Residential | • | (A) & Night Time A) & Night Time- | · · · |

 Table 4.5 Predicted Noise Incremental Values

Total noise level in all the sampling areas is well below the CPCB standards for industrial and residential areas. By adopting suitable mitigation measures, the noise levels due to the project can be controlled further.

| Location | Maximum | Nearest | PPV in | Fly rock | Aiı | Blast |
|----------|-----------|------------|--------|----------|----------|------------|
| ID | Charge in | Habitation | mm/s | distance | Pressure | Sound |
| D1 | kgs | in m | 0.104 | in m | (kPa) | Level (dB) |
| P1 | 19 | 870 | 0.104 | 19 | 0.03 | 124 |

Table 4.6 Predicted PPV Values due to Blasting

| | Maximum | Radial | | Fly rock | Air | Blast |
|----------------|------------------|------------------|----------------|------------------|-------------------|------------------------|
| Location ID | Charge in kgs | Distance in m | PPV in mm/s | distance in m | Pressure (kPa) | Sound Level (dB) |
| | | 100 | 3.32 | | 0.45 | 147 |
| | | 200 | 1.09 | | 0.20 | 140 |
| P1 | 19 | 300 | 0.57 | 19 | 0.12 | 136 |
| | | 400 | 0.36 | | 0.09 | 133 |
| | | 500 | 0.25 | | 0.07 | 130 |

The peak particle velocity produced by the charge of 19 kg is well below that of 8 mm/s as per Directorate General of Mines Safety for safe level criteria through Circular No. 7 dated 29/8/1997.

Mitigation Measures

- The blasting operations in the cluster quarries are carried out without deep hole drilling and blasting using delay detonators which reduce the ground vibrations
- Proper quantity of explosives, suitable stemming materials and appropriate delay system will be adopted to avoid overcharging and for safe blasting
- ✤ Adequate safe distance from blasting will be maintained as per DGMS guidelines
- Blasting shelter will be provided as per DGMS guidelines
- Blasting operations will be carried out only during day time
- The charge per delay will be minimized and preferably a greater number of delays will be used per blasts
- During blasting, other activities in the immediate vicinity will be temporarily stopped
- Drilling parameters like depth, diameter and spacing will be properly designed to give proper blast

- A fully trained explosives blast man (Mining Mate, Mines Foreman, 2nd Class Mines Manager/ 1st Class Mines Manager) will be appointed
- A set of shot firing rules will be drawn up and blasting shall commence outlining the detailed operating procedures that will be followed to ensure that shot firing operations on site take place without endangering the workforce or public
- Sufficient angular stemming material will be used to confine the explosive force and minimise environmental disturbance caused by venting / misfire
- The detonators will be connected in a predetermined sequence to ensure that only one charge is detonated at any one time and a NONEL or similar type initiation system will be used
- The detonation delay sequence shall be designed so as to ensure that firing of the holes is in the direction of free faces so as to minimise vibration effects
- Appropriate blasting techniques shall be adopted in such a way that the predicted peak particle velocity shall not exceed 0.251mm/s
- Vibration monitoring will be carried out every 6 months to check the efficacy of blasting practices.

4.6 BIOLOGICAL ENVIRONMENT

Anticipated Impact

- There shall be negligible air emissions or effluents from the project site. During loading the truck, dust generation will be likely. This shall be a temporary effect and not anticipated to affect the surrounding vegetation significantly.
- Most of the land in the buffer area is undulating terrain with crop lands, grass patches and small shrubs. Hence, there will be no effect on flora of the region.
- Carbon released from quarrying machineries and tippers during quarrying would be 3034 kg per day, 819134 kg per year and 4095672 kg over five years, as provided in Table 4.8.

Table 4.8 Carbon Released During Five Years of Rough Stone and Gravel Production

| | Per day | Per year | Per five years |
|----------------------------------|---------|----------|----------------|
| Fuel consumption of excavator | 172 | 46452 | 232259 |
| Fuel consumption of compressor | 18.8 | 5076 | 25380 |
| Fuel consumption of tipper | 941 | 254119 | 1270597 |
| Total fuel consumption in liters | 1132 | 305647 | 1528236 |
| Co ₂ emission in kg | 3034 | 819134 | 4095672 |

Mitigation Measures

- During conceptual stage, the top bench will be re-vegetated by planting local /native species and lower benches will be converted into rainwater harvesting structure following completion of mining activities, which will replace habitat resources for fauna species in this locality over a longer time.
- Existing roads will be used; new roads will not be constructed to reduce impact on flora.

Carbon Sequestration

- To mitigate carbon emission due to mining activities, we recommend planting trees around the quarry to offset the carbon emission during quarrying. A tree can sequester 25235 kg of carbon per year. Therefore, we recommend planting large number of trees around the quarry and near school campuses, government wasteland, roadsides etc.
- As per the greenbelt development plan as recommended by SEAC), about 1053 trees will be planted within three months from the beginning of mining. These trees, when grown up would sequester carbon of about 126174 kg of the total carbon, as provided in Table 4.9.

| CO ₂ sequestration in kg | 93 | 25235 | 126174 |
|--|------|--------|---------|
| Remaining CO ₂ not sequestered in kg | 2940 | 793900 | 3969499 |
| Trees required for environmental compensation | | 33079 | |
| Area required for environmental compensation in hectares | | 66 | |

Table 4.9 CO2 Sequestration

4.7 SOCIO ECONOMIC ENVIRONMENT

Anticipated Impact

- Dust generation from mining activity can have negative impact on the health of the workers and people in the nearby area.
- ✤ Approach roads can be damaged by the movement of tippers
- Increase in Employment opportunities both direct and indirect thereby increasing economic status of people of the region.

Mitigation Measures

- Good maintenance practices will be adopted for all machinery and equipment, which will help to avert potential noise problems.
- Green belt will be developed in and around the project site as per Central Pollution Control Board (CPCB) guidelines.

- Air pollution control measure will be taken to minimize the environmental impact within the core zone.
- For the safety of workers, personal protective appliances like hand gloves, helmets, safety shoes, goggles, aprons, nose masks and ear protecting devices will be provided as per mines act and rules.
- Benefit to the State and the Central governments through financial revenues by way of royalty, tax, duties, etc.., from this project directly and indirectly.
- From above details, the quarry operations will have highly beneficial positive impact in the area.

4.8 OCCUPATIONAL HEALTH MEASURES

All the persons will undergo pre-employment and periodic medical examination.

Employees will be monitored for occupational diseases by conducting the following tests

- General physical tests
- Audiometric tests
- ♦ Full chest, X-ray, Lung function tests, Spiro metric tests
- Periodic medical examination yearly
- ♦ Lung function test yearly, those who are exposed to dust
- ♦ Eye test

Essential medicines will be provided at the site. The medicines and other test facilities will be provided at free of cost. The first aid box will be made available at the mine for immediate treatment. First aid training will be imparted to the selected employees regularly. The lists of first aid trained members shall be displayed at strategic places.

CHAPTER V

ANALYSIS OF ALTERNATIVES (TECHNOLOGY AND SITE)

The mineral deposits are site specific in nature; hence question of seeking alternate sites do not arise for the projects.

CHAPTER VI

ENVIRONMENT MONITORING PROGRAM

Regular monitoring program of environmental components is essential to take into account the changes in the environmental components as shown in Table 6.1. The Objectives of monitoring is:

- ✤ To check or assess the efficiency of the controlling measures;
- ✤ To establish a data base for future impact assessment studies.

| S. | Environment | 1 Post Environmental | | itoring | |
|-----|-----------------------------|---|-------------------|------------------------------------|---|
| | | Location | | <u> </u> | Parameters |
| No. | Attributes | | Duration | Frequency | |
| 1 | Air Quality | 2 Locations (1 Core & 1 Buffer) | 24 hours | Once in 6 months | Fugitive Dust, PM _{2.5} , PM ₁₀ , SO ₂ and NO _x . |
| 2 | Meteorology | At mine site before start of Air Quality Monitoring & IMD Secondary Data | Hourly / Daily | Continuous online monitoring | Wind speed, Wind direction, Temperature, Relative humidity and Rainfall |
| 3 | Water Quality Monitoring | 2 Locations (1SW & 1 GW) | - | Once in 6 months | Parameters specified under IS:10500, 1993 & CPCB Norms |
| 4 | Hydrology | Water level in open wells in buffer zone around 1 km at specific wells | - | Once in 6 months | Depth in m BGL |
| 5 | Noise | 2 Locations (1 Core & 1 Buffer) | Hourly – 1 Day | Once in 6 months | Leq, Lmax, Lmin, Leq Day & Leq Night |
| 6 | Vibration | At the nearest habitation (in case of reporting) | _ | During blasting Operation | Peak Particle Velocity |
| 7 | Soil | 2 Locations (1 Core & 1 Buffer) | _ | Once in six months | Physical and Chemical Characteristics |
| 8 | Greenbelt | Within the Project Area | Daily | Monthly | Maintenance |

 Table 6.1 Post Environmental Clearance Monitoring Schedule

Source: Guidance of manual for mining of minerals, February 2010

6.2 BUDGETARY PROVISION FOR EMP

The cost in respect of monitoring of environmental components has been shown in Table 6.2.

| S. No. | Parameter | Capital Cost | Recurring Cost per annum |
|--------|------------------------|--------------|--------------------------|
| 1 | Air Quality | - | Rs. 60,000/- |
| 2 | Meteorology | - | Rs. 15,000/- |
| 3 | Water Quality | - | Rs. 20,000/- |
| 4 | Water Level Monitoring | | Rs. 10,000/- |
| 5 | Soil Quality | - | Rs.20,000/- |
| 6 | Noise Quality | - | Rs.10,000/- |
| 7 | Vibration Study | - | Rs.1,50,000/- |
| 8 | Greenbelt | - | Rs.10,000/- |
| | Total | - | Rs.2,95,000 /- |

Table 6.2 Environment Monitoring Budget

Source: Field Data

CHAPTER VII ADDITIONAL STUDIES

7.1 RISK ASSESSMENT

Risk Assessment is all about prevention of accidents and to take necessary steps to prevent it from happening. The methodology for the risk assessment is based on the specific risk assessment guidance issued by the Directorate General of Mine Safety (DGMS), Dhanbad, vide circular No.13 of 2002, dated 31st December, 2002. The DGMS risk assessment process is intended to identify existing and probable hazards in the work environment and all operations and assess the risk levels of those hazards in order to prioritize those that need immediate attention. Further, mechanisms responsible for these hazards are identified and their control measures, set to timetable are recorded along with pinpointed responsibilities. The whole quarry operation will be carried out under the direction of a Qualified Competent Mine Manager holding certificate of competency to manage a metalliferous mine granted by the DGMS, Dhanbad for proposed project.

7.2 DISASTER MANAGEMENT PLAN

The objective of the disaster management plan is to make use of the combined resources of the mine and the outside services to:

- Rescue and medical treatment of casualties;
- ✤ Safeguard other people;
- Minimize damage to property and the environment;

- Initially contain and ultimately bring the incident under control;
- Secure the safe rehabilitation of affected area; and
- Preserve relevant records and equipment for the subsequent inquiry into the cause and circumstances of the emergency.

7.3 CUMULATIVE IMPACT STUDY

- The results on the cumulative impact of the two proposed projects on air environment of the cluster do not exceed the permissible limits set by CPCB for air pollutants.
- The cumulative results of noise for the habitation in consideration do not exceed the limit set by CPCB for residential areas for day time.
- PPV resulting from three proposed projects is well below the permissible limit of Peak Particle Velocity of 8 mm/s.
- The three proposed project will allocate Rs.15,00,000/- towards CER as recommended by SEAC.
- The three proposed projects will directly provide jobs to about 62 local people.
- The proposed projects will plant about 3251 saplings in and around the lease area.
- The proposed projects will add 408 PCU per day to the nearby roads.

7.4 PLASTIC WASTE MANAGEMENT PLAN

The Project Proponent shall comply with Tamil Nadu Government Order (Ms) No. 84 Environment and Forest (EC.2) Department Dated: 25.06.2018 regarding ban on one time use and throw away plastics irrespective of thickness with effect from 01.01.2019 under Environment (Protection) Act, 1986.

Objective

- ✤ To investigate the actual supply chain network of plastic waste.
- To identify and propose a sustainable plastic waste management by installing bins for collection of recyclables with all the plastic waste
- Preparation of a system design layout, and necessary modalities for implementation and monitoring.

| S. No. | Activity | Responsibility |
|--------|--|----------------|
| 1 | Framing of Layout Design by incorporating provision of the | Mines Manager |
| | Rules, user fee to be charged from waste generators for | |
| | plastic waste management, penalties/fines for littering, | |
| | burning plastic waste or committing any other acts of public | |
| | nuisance. | |

| 2 | Enforcing waste generators to practice segregation of bio- | Mines Manager |
|---|---|---------------|
| | degradable, recyclable and domestic hazardous waste. | |
| 3 | Collection of plastic waste. | Mines Foreman |
| 4 | Setting up of Material Recovery Facilities. | Mines Manager |
| 5 | Segregation of Recyclable and Non-Recyclable plastic waste at Material Recovery Facilities. | Mines Foreman |
| 6 | Channelization of Recyclable Plastic Waste to registered recyclers. | Mines Foreman |
| 7 | Channelization of Non-Recyclable Plastic Waste for use either in Cement kilns, in Road Construction. | Mines Foreman |
| 8 | Creating awareness among all the stakeholders about their responsibility. | Mines Manager |
| 9 | Surprise checking's of littering, open burning of plastic waste or committing any other acts of public nuisance. | Mine Owner |

CHAPTER VIII PROJECT BENEFITS

Various benefits are envisaged due to the proposed mine and benefits anticipated from the proposed project to the locality, neighbourhood, region and nation as a whole are:

- Direct employment to 24 local people
- Rain water harvesting structures to augment the water availability for irrigation and plantation and ground water recharge.
- Creation of community assets (infrastructure) like school buildings, village roads/ linked roads, dispensary & health Centre, community Centre, market place etc.,
- Strengthening of existing community facilities through the Community Development Program.
- Skill development & capacity building like vocational training
- Awareness program and community activities, like health camps, medical aids, sports & cultural activities, plantation etc.,
- CSR activities mainly contributing to education, health, training of women self-help groups and infrastructure etc., will be taken up in the Thollamur Village. CSR budget is allocated as 2.5% of the profit.
- ✤ Rs. 5,00,000 will be allocated for CER.

CHAPTER IX

ENVIRONMENT MANAGEMENT PLAN

In order to implement the environmental protection measures, an amount of Rs.4018570 as capital cost and recurring cost as Rs.1924232 as recurring cost/annum is proposed considering present market price considering present market scenario for the proposed project. After the adjustment of 5% inflation per year, the overall EMP cost for 5 years will be Rs. 14722736.

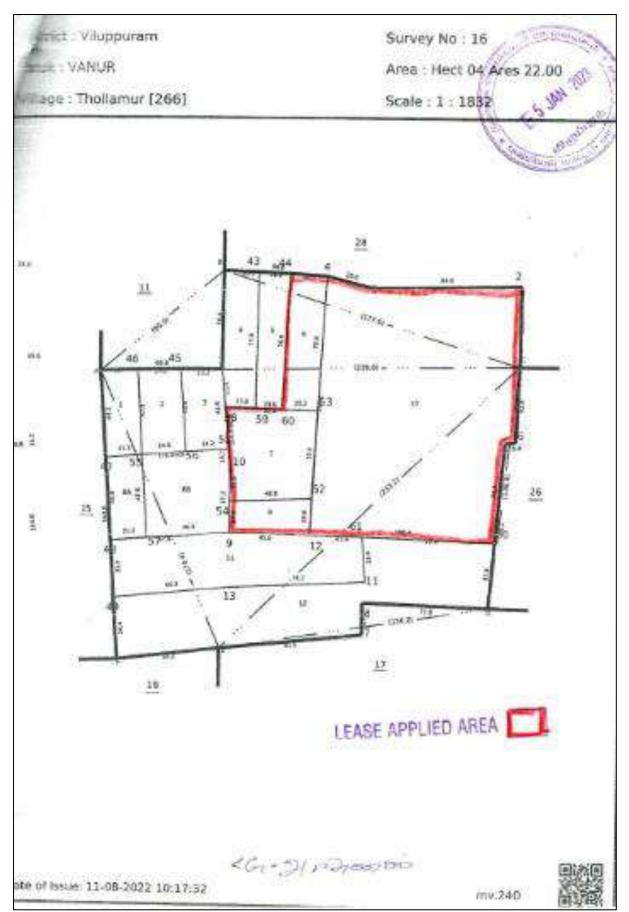
CHAPTER X

CONCLUSION

Various aspects of mining activities were considered and related impacts were evaluated. Considering all the possible ways to mitigate the environmental issues, environmental management plan (EMP) was prepared and fund has been allocated for the same. The EMP is dynamic, flexible and subjected to periodic review. For project where the major environmental impacts are associated, EMP will be under regular review. Senior management responsible for the project will conduct a review of EMP and its implementation to ensure that the EMP remains effective and appropriate. Thus, the proper steps will be taken to accomplish all the goals mentioned in the EMP and the project will bring the positive impact in the study area.

LAND DOCUMENTS

Some of the important land related documents are shown in below.



An FMP Sketch Showing Proposed Lease Area in Red Colour

219-12/24/22, 2:49 PM லப்பு வில்லை இணைய சேனை அப்புக்கள் விலையில் கிலாக்கள் பார்வையிட அ-படுவேடு விவரங்கள் ANNEXURE மாவட்டம் : விருப்புரம் 5 5 JAN 200 ALLUS I CONSORT இராமம் : தொள்ளாமூர் 9. soler euseraph 3-3 2. Lato elider 36 (in column 2. 8. C.B. (44 4 68) 10. ment attal ٠ 3. Limpulcia 11. Editoria (m. - Guan) \$.\$\$ -14 แม่เรื่อม สสสส 12. UNIU (Gantidiu) - 8 - 16.00 4. U(88) 401 13. Gange Brien (15 0.89 5. 80TR / TUSEPOINT តុយន្តនុណាគាំ - (01L) 4. Bass Sch came Libme 14. LL L. M. 41492 450 7. Utimet ALBITCH 15. O.G.s. . # Bit Suiteur 16. GUNIÝ 1.nzBed . രമിവപ്പ 1: (பற்கள்) , தலைப் / சான்றிதழ் தகப் மிலாங்கள் தின் பதிலே, ஒனிதற்து பெறப்பட்டனல தலற்தை தால்கள் http://eservices.tn.gov.in என்ற இன்னாம் தகத்தில் 20622 என்ற குற்பபு என்னை உள்ளீடு செய்து உற்றி செய்துகொள்ளவும், 人の、シリテン・コアカラ Hip: Deservices in go: elevences new lond aregistraci_in htm?lanten 101

A-Register Document

| 02.2.51 PM | | லக் இசுனம் சேசும் - அப்றியே? பற்றேடு விவரங்கள் | | |
|---------------------------------|--|---|---------------------------|--------|
| | | cilla accella accenti censer | 1355 | arang. |
| சையட்டம் 1 விழப்பு | ரம் | | 100 | ph 70 |
| வட்டம் : லானூர் | | | | Sr ho |
| இராமம் : தொள்ளா | 16Að | | 6 60. | |
| L ye cale | 16 | 9. കൽ ഡെങ്കുക് ശ്യൂൻ | 7.2 | 1.00 |
| . ४.८.जिलीका सन्दर्भ | 7 | 10. மண் தா ம் | 4 | |
|). பிரையப்பும் உட்விரிவு எண் | -5,6 | 11. Briverso (eg Gam) | 5.55 | |
| | P | 12. LITÚLI (96063LI) 93) | | |
| i Jaga / puggeand) | ரயத்துவாறி | 13. Guirdia: Bhineu (m - enu) | 1.33 | |
| . நிலத்தின் ஷனக | Lighter | 14. LELT SHT | 450 | |
| 7. பாசன ஆதாரல் | | 15. edilar | | |
| 8. BID RUTHION | (e) | 16. Guud | 1.33Bell | |
| கறிப்பு 1: | | | | - |
| | gaging present http | ningjagi நகல் விலரங்கள் மின ப p://eservices.tn.gov.in என்ற சிடு செய்து உறுற் செய்துகொண் | ழக்காம தசத்தில் 20622 என் | |
| | Soperin, pearly / er gagong prisph http | p://eservices.tn.gov.in adm | ழக்காம தசத்தில் 20622 என் | |
| | Soperin, pearly / er gagong prisph http | p://eservices.tn.gov.in adm | ழக்காம தசத்தில் 20622 என் | |
| | Bolleviar, Benner Frank | p://eservices.tn.gov.in adm do or Lap II.gl0 Or LapOsculo | ழக்காம தசத்தில் 20622 என் | |
| | Soperin, pearly / er gagong prisph http | p://eservices.tn.gov.in adm do or Lap II.gl0 Or LapOsculo | ழக்காம தசத்தில் 20622 என் | |

A-Register Document

| | | നം ഉത്തെ നേപ കുറത്തു. പളിലേട്ട തിലന്ത്രൻ | Promos in |
|-------------------------------|----------------------|--|----------------------------|
| மாவட்டம் ட விருப்பு | րհ | | 11 |
| லட்டம் (வாதார் | | | (M) 102 |
| லராமம் : தொள்ளா | cet . | | (. 5 mm |
| 1. (10) ante | 16 | 9. ക്ഷേ പെങ്ങുന്ന ക്ഷേർ | 7-2 |
| 2. e. i. i3dict com | 9 | 10. issier gitti | 4 |
| 7. பன்றய புல உட்பிரிவு எண் | -3 | 11. Brana (m Gan) | |
| s. une | P | (2. បាចាប់រដ្ឋ (ទីសេត្រង់សេ ថ្ ទៅ) | |
| S. ARTH / THISBART | ரயத்துவாரி | Gunta Elerer (他 - 何心) | 0.47 |
| 6. நிலத்தின் வகை | புத்தை | 14. LILLIT HOM | 480 |
| 7. Lineva warmb | | 15. @ @UU | 2): - |
| 5 BOS BUTRIOT | £ | (6. GUILIP | 1.008/07 |
| | | | |
| | Bassano graissa http | ஸ்ஜிதழ் நகப் விலரங்கள் மில் ப p://eservices.tn.gov.in என்ற ரீடு செய்த உற்தி செய்துகோள் | |
| | Bassano graissa http | p://eservices.tn.gov.in dong | garamu garg@di 20622 adirg |
| | Bassano graissa http | p://eservices.tn.gov.in dong | garamu garg@di 20622 adirg |

A-Register Document

| | | லைக் இணைய சேனை - அப்இலே) -படுவேடு விஷரங்கள் | Turner (| 2.3 |
|--------------------------------|---|---|--------------------------|-----|
| மாவட்டம் : விகுப்பு | ψub | | 15/ 00 | 8 |
| வட்டம் : வாதுள் | | | 14 10 | 1 |
| லராமம் : தொள்ளா | topi | | 2-3 | m |
| 3. വയ ത ഞ്ഞ | 14 | 9. மண் எயன்றல் எத்தல் | 7-2 | 1 |
| 2. n. i. Ather wain | 10 | 10. usin gab | • | |
| 3. பன்றுப் பல உட்பிரிஷ் எண் | -7,8 | 11. \$6404 (g - Qg3) | 5.55 | |
| 4. uneB | • | 12. արևել (Աթյունտ, մ տոյ) | | |
| s | ரலத்துவாரி | 53. මහාජය විරාහන (ස - හෝර | 8.99 | |
| 6. நீலத்தின் வகை | പുള്ളം | 24. UCL/Hatafr | 480 | |
| 7. பாசன ஆதாரம் | | 05 (609kin) | | |
| 8. GO GUIMUIT | | TE PLICIT | 1.869kml | |
| | Sabas snash ht | என்றிதற் தகம் விலரங்கள் மின் ப tp://eservices.tn.gov.in என்ற ஸிடு செய்த உற்றி செய்தகொண் | இணைய தாத்தில் 20632 என்ற | |
| | Sabas snash ht | tp://eservices.tn.gov.in many | இணைய தாத்தில் 20632 என்ற | |
| | Sabas snash ht | tp://eservices.tn.gov.in many | இணைய தாத்தில் 20632 என்ற | |
| | Sabas snash ht | tp://eservices.tn.gov.in many | இணைய தாத்தில் 20632 என்ற | |
| | Sabas snash ht | tp://eservices.tn.gov.in many | இணைய தாத்தில் 20632 என்ற | |
| | Sabas snash ht | tp://eservices.tn.gov.in many | இணைய தாத்தில் 20632 என்ற | |
| | Sabas snash ht | tp://eservices.tn.gov.in many | இணைய தாத்தில் 20632 என்ற | |
| | Sabas snash ht | tp://eservices.tn.gov.in many | இணைய தாத்தில் 20632 என்ற | |
| | Sabas snash ht | tp://eservices.tn.gov.in many | இணைய தாத்தில் 20632 என்ற | |
| | Sabas snash ht | tp://eservices.tn.gov.in many | இணைய தாத்தில் 20632 என்ற | |
| | Sabas snash ht | tp://eservices.tn.gov.in many | இணைய தாத்தில் 20632 என்ற | |
| | Seafter in griftigen ht golfking expression a er | tp://eservices.tn.gov.in cong eng Caring 2.06) Caring Carine | இணைய தாத்தில் 20632 என்ற | |
| | Sabas snash ht | tp://eservices.tn.gov.in cong eng Caring 2.06) Caring Carine | இணைய தாத்தில் 20632 என்ற | |

A-Register Document

| | | 6 | 0 v. facu o | palapa or angereith a barrand 1 S | ian fi |) 13Meij | R | S JMR TO |
|----|-------------------------|--------------------------|---|---|------------|---|-----------------------------------|---------------|
| | പ്പ്യവന്ന് ഡർ : മുനർ | | | econortest | ** | tulik ti wegen octure enter i A | | Charles - |
| | rist | | siera | | 235 CM 11 | obdul | | |
| | a.c.dday | ydr® | riù - | ndri | ànú | uta | Constant. | 6 distant and |
| | | untry | gian | unių | float | Gaps - 41 | Steel Steel | |
| 11 | 54 | 29204 - ert 0 - 14.00 | 19 · WU 0.59 | 69804 - 09 | | 9909 - 401 | - | 13-69-2014 |
| 31 | | 0 - 17.05 | 0.71 | | - | - | | 13-08-2012 |
| 31 | 7 | 0-19.00 | 0.89 | 57 | 2 | | - | 13-08-2012 |
| 16 | 10 | 1 - 62.00 | 8.99 | + | | 77. | 0.20 | 13-08-2012 |
| 14 | 2 | 0 - 11.60 | 0.61 | + | - | 5 | | 13-08-2012 |
| 16 | 3 | D+11.00 | 0.61 | 340 | - | - | - | 13-08-2012 |
| 16 | | 0 · 15.00 | 0.63 | - | | 100 | 4 | 13-08-2012 |
| 16 | 5 | 0 - 12.00 | 0.67 | - | 87 | 1.3 | - | 13-08-2012 |
| 16 | 6 | a - 16.00 | 0.89 | | - | - | 10 | 13-08-2012 |
| 16 | 7 | 0 - 24.00 | 1,33 | - | | | | 13-08-201 |
| 46 | - | 0 - 23.00 | 1.28 | - | 1.00 | - | | 13-09-201- |
| 16 | 9 | 0-8.59 | 0.47 | 13 | - 20 | 19 | - | 13-08-201 |
| | | 3 + 32.50 | 17.78 | 1 | 1 | 1 | | |
| | | 2. 306.22 | ttps://45 sola addi. unit 11-08- Gaieralda | ervices.tn.g oainear e.d 2022 anig: 1 | 0:13:26 AM | பற்கேட்டில்கும் இணைப் நலக்கி தழி மெழ்தில் நேரத்தில் ஆச்சடி படித்து 35/GPR | а 07702721 ангийн саймаа дэ | |

Copy of Patta Chitta Documents

| 10 | антоние обрание и обрание | 10 10 10 10 10 10 10 10 10 10 10 10 10 1 | 10 10 10 10 10 10 10 10 10 10 10 10 10 1 | | den einf | b Letal 18 dill 1 auflei | - MBB MUT | 04 3. | a)@\$49\$ " | angung canadati -Ganad | | ippi | amad ! | 10 | 33 |
|--|--|--|--|------------------|-----------------|--|-------------------|------------------|-----------------------------------|--|-----|----------------|-------------------------------|-------|----|
| 16 10 1.62 8.99 480 086 00 800 8049 | 16 10 162 8 99 480 08 80 00 80 80 80 80 80 80 80 80 16 60 80 1 0 60 80 1 0 60 80 1 0 60 80 1 16 10 10 10 10 10 10 10 10 10 10 10 10 10 | 16 10 1.62 8.99 480 086000 8989 8989 | 16 10 1.62 8.99 480 086 00 800 804 | film Average and | a C.Beter cale. | linin | Śrecu. | ge turat wing 86 | பெடியும் என்னும் தல்லது அனுபோக | ຄືແຮ່ງຄືກຳ ຫລຸດ ແຊເບີ ແຂະເຊຍ ຈາງແນນແຂະການ ແມ່ນຄື, ບໍ່ເປັງການອຸກ. | | undfilde Quart | илесят (держен). чини пила | 1.000 | |
| 16 6 0 10 0 28 11 d 53 28 1 1 2 1 2 1 2 1 2 1 2 1 2 1 2 1 2 1 | 16 6 0 b ² 0 8 " d 5 5 d 1 8 5 d 1 8 5 d 1 1 1 1 1 1 1 1 1 1 1 1 1 1 1 1 1 1 | 16 6 0 10 0 28 11 d 53 28 1 1 2 1 2 1 2 1 2 1 2 1 2 1 2 1 2 1 | 16 6 0 b ² 0 8 " d 5 5 d 1 8 5 d 1 8 5 d 1 1 1 1 1 1 1 1 1 1 1 1 1 1 1 1 1 1 | (0) | (7) | And and a state of the state of | a contract of the | | (4) | 10 | (8) | (9) | (99) | (m) | ņ |
| 16 6 01 08 1 | 16 6 0 0 08 " | 16 6 01 08 1 | 16 6 0 0 08 " | 16 | 10 | 1.63 | 8.99ª | 480 | கூகதி | | | Eady | 1200 | | |
| 16 7 94 1.29 . d | 16 | 6 | 16.0 | 089 | | d | | | 694 | | | |
| 16 9 885 02 . A Egity 2 minor a ask (6 10 2 minor a ask (6 10 | 16 9 885 02 . A Egity 2 minor a ask (6 10 2 minor a ask (6 10 | 16 9 885 02 . A Egity 2 minor a ask (6 10 2 minor a ask (6 10 | 16 9 885 02 . A Egity 2 minor a ask (6 10 2 minor a ask (6 10 | 16 | 7 | 3.4 | 1.33 | 140 | d - | - | | Sein. | | -74 | |
| 2 anton je azal ((6,0 2 u azzi Banda) v ver var var (6,0 2 u az az angezežen (6,0 2 u az | 2 anton je azal ((6,0 2 u azzi Banda) v ver var var (6,0 2 u az az angezežen (6,0 2 u az | 2 anton je azal ((6,0 2 u azzi Banda) v ver var var (6,0 2 u az az angezežen (6,0 2 u az | 2 anton je azal ((6,0 2 u azzi Banda) v ver var var (6,0 2 u az az angezežen (6,0 2 u az | 16 | 9 | | | 1 | A | | | 1.00 | | | |
| (6,000 Anose Banda) u un var var an | (6,000 Anose Banda) u un var var an | (6,000 Anose Banda) u un var var an | (6,000 Anose Banda) u un var var an | 1 | 1 | | 1 | | 2 millions in the | 531 | 1 | 100 | A | 2.1 | |
| | | | | | | el | 98 | sâuc |)&(p&·) | | | dismetal | B gmaia | 100 C | |
| | | | | | | | | | | | | | | | |
| | | | | | | | | | | | | | | | |
| | | | | | | | | | | | | | | | |

Adangal Document